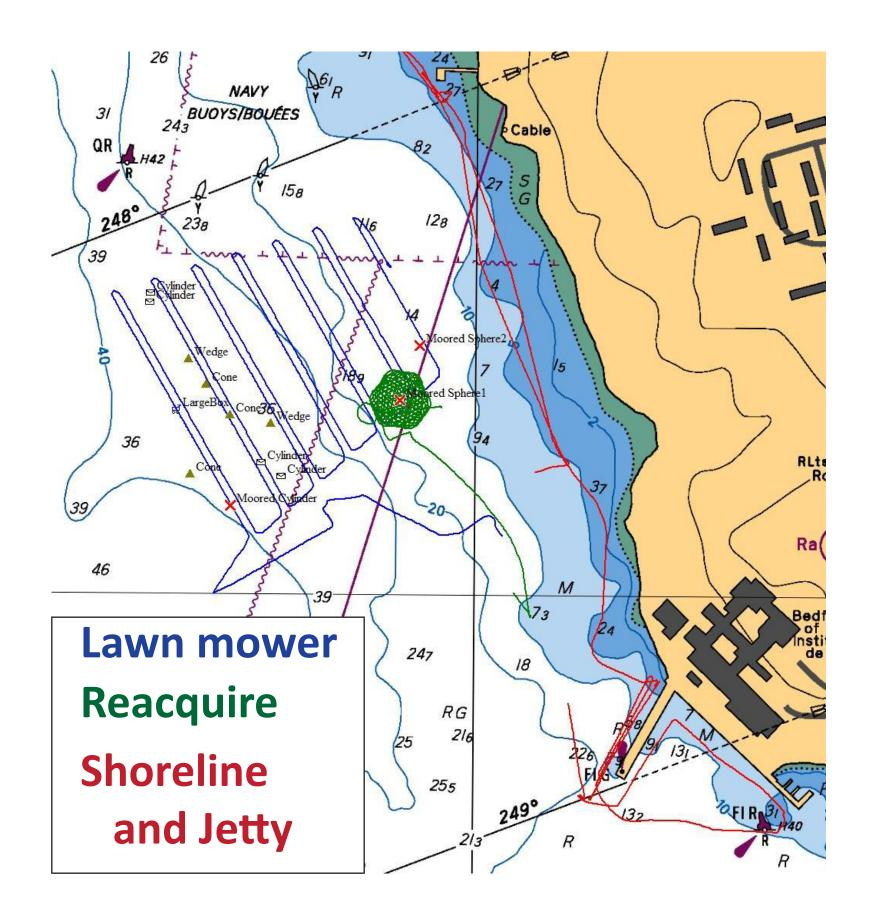


Evaluation of a New 3-D Sidescan Sonar for Naval Mine Countermeasures Applications Anna Crawford (DRDC Atlantic) and Paul Kraeutner (Ping DSP Inc.)

Abstract: DRDC recently tested a new 3-D sidescan sonar, the Ping DSP 3DSS-DX-450, for Naval Mine Countermeasures (NMCM) applications. It was acquired through the Build in Canada Innovation Program (BCIP) and was evaluated during a 2-week trial in Feb 2016. The ability of this sonar to resolve angle of arrival of return echoes should improve detection over conventional sidescan sonar in geometries such as mid-water moored targets, next to sea-wall structures or in very shallow water. The sonar was integrated with DRDC's Sea Robotics Unmanned Surface Vehicle (USV) catamaran and trials were performed in Bedford Basin, operating out of the Bedford Institute of Oceanography (BIO), mostly over an established NMCM practice area containing mine-like targets. The DRDC testing was concentrated specifically on evaluation as an MCM sensor.




Survey lines: Routine MCM surveys are specified by coverage, with staggered line spacing to cover the sidescan nadir gap on the subsequent pass ("lawn mower"). Also shown is a "reacquire" mission, designed to provide multiple passes at varying range and look-angle over a particular object on the seabed. Surveys were also run along the shoreline in very shallow water and along the

Objectives: Evaluation of the sonar specifically for use in NMCM survey, with particular focus on 3-D imaging capabilities:

- detection of mid-water moored targets,
- close to jetty or sea-wall structures where conventional sidescan sonar systems suffer multipath interference,
- very shallow water (VSW),
- fit on DRDC's USV, a platform which allows forward deployment in NMCM applications for environmental

jetty, where CCGS ships were berthed.



3-D sidescan Intensity 2-D sidescan 3-D sidescan Depth

Mid-water moored sphere: the target shadow shows in 2-D and 3-D sidescan,

assessment and seabed survey.




Sea Robotics USV-2600 4-m catamaran unmanned surface vehicle, with sonar installed at bottom of keel


Canadian Hydrographic Conference 2016, Halifax, May 16-19 2016





but the body of the target is only visible in the depth, not intensity. (1 m diameter sphere on 3 m tether)





Conclusions:

3DSS is very effective in locating mid-water moored targets,

Very Shallow Water: in 5 m depth, running water parallel to shore, the sonar sees into water depths of about 2 m at outer range (stbd side to right). Results in water as shallow as 3 m were comparable. Typical range up-slope of 6-8 times water depth.



USV just off BIO Jetty

Acknowledgements: Technical support provided by Mark Butowski (Ping DSP Inc.), Peter Pledge (NRCan) and Brett Pickrill, Tim Murphy and Owen Shuttleworth (DRDC Atlantic).

impressive performance in VSW and alongside jetty,

• NMCM is different from hydrography, but requires some of the same performance features in a sonar. Absolute water depth is not a priority for NMCM (usually), but good highlight-background-shadow signal contrast ratio and ground resolution are required for object detection. Moored targets are a problem for conventional towed sidescan systems.